
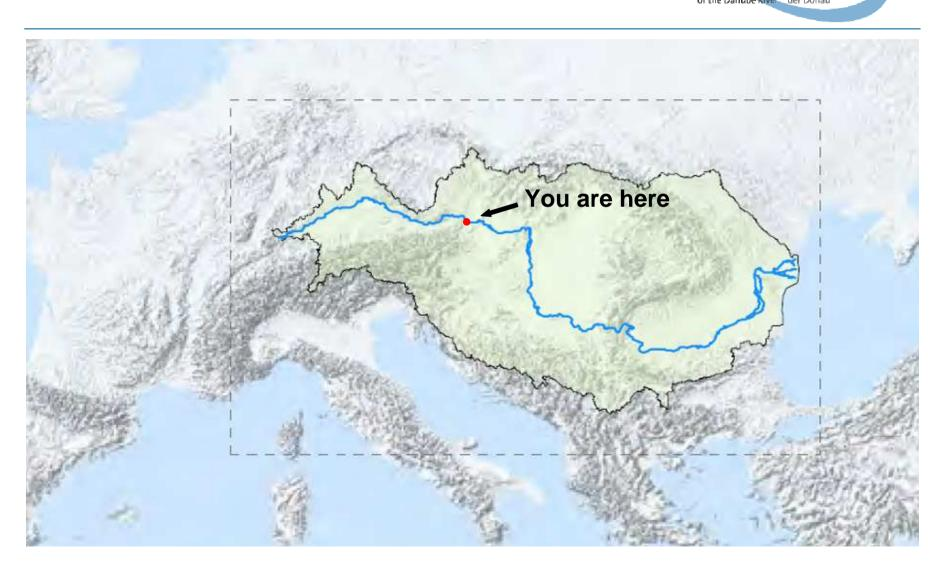
Public Participation in RBM Planning





Danube River Basin





Public participation: Why?



International Commission for the Protection of the Danube River der Donau



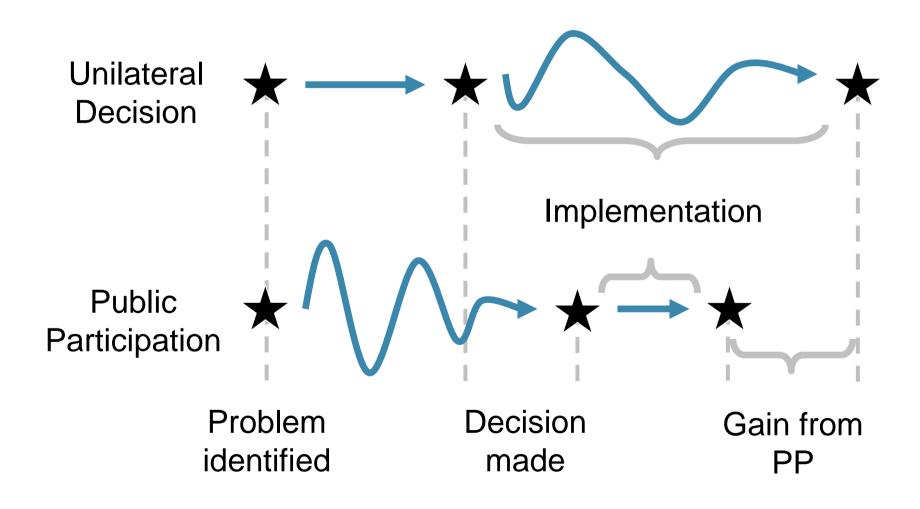
WFD & EFD: Public participation is required!





Beyond legal needs: Finding solutions faster

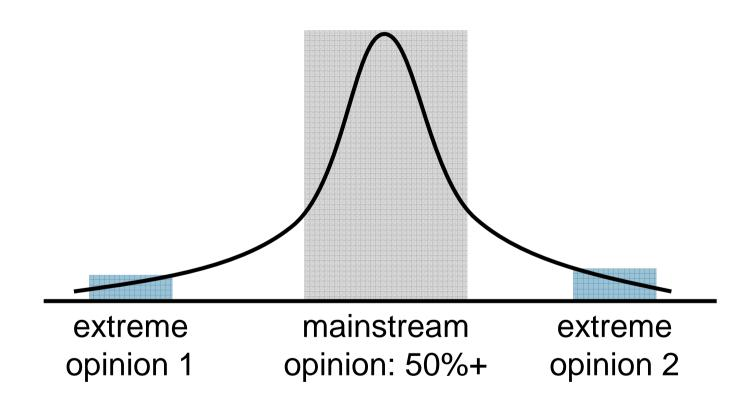




After Creighton 2005

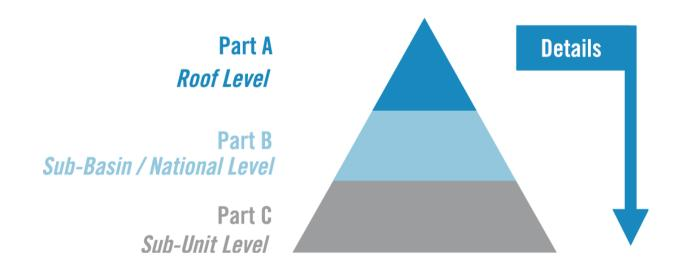
Objective: get the full spectrum of opinions





Public participation: How?





Part A: ICPDR

Part B: Countries, bi-lateral, sub-basin organisation

Part C: Management units within country (e.g. municipality)

Stakeholder Involvement: 23 Observers










viadonau















CED/A













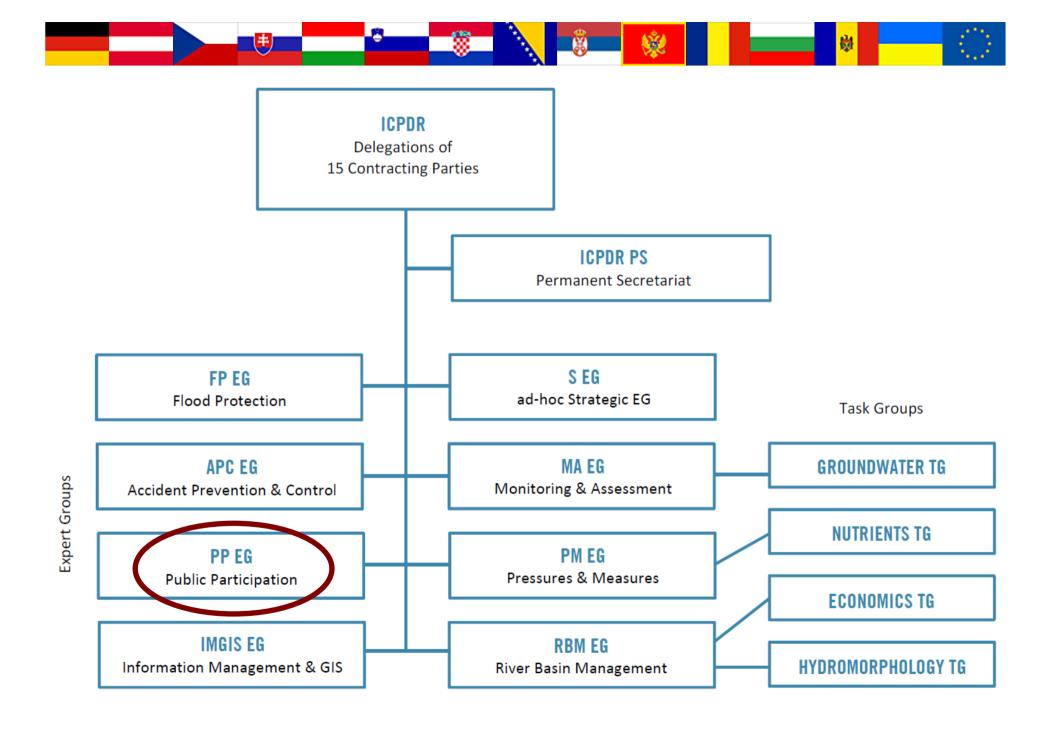












Public participation through Expert Group





Public Participation for DRB management plans





Management Plans Public consultation stages



	DRBMP (WFD)	FRMP (EFD)
2013	PP time table	PP time table
2014	Significant Water Management Issues	Flood Risk Maps & Flood Hazard Maps
2015	Draft 2nd DRBMP	Draft 1st FRMP

Each step: 6 months consultation period

See: www.icpdr.org/main/activities/consultation-2015

Planned activities



- Collection & consideration of comments from all 3 consultation steps
- Questionnaires
- Low-level interactive tool
- Specific publications (print, film clip)
- Stakeholder consultation workshop
- Social media
- Use of existing public information tools



Get updates: Danube Watch



International Commission for the Protection of the Danube River der Donau



Thank you!





Further information: www.icpdr.org